
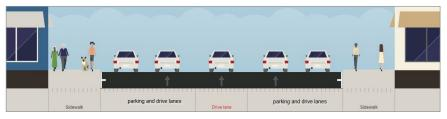
7th Street Bus Lane



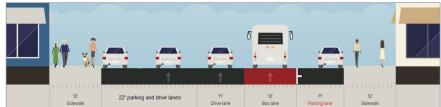




7th Street Existing Conditions



7th Street Sample Cross Section with Bus Lane



Why bus lanes?

- Improve the speed and reliability of service for customers
- Increase capacity of street to move people into and out of downtown
- Better reliability decreases wait time and congestion at bus stops
- Cost-effective investment in multimodal transportation, reducing emissions
- With workers returning downtown, now is the time to make transit a more attractive option to avoid gridlock

Why 7th Street?

- Key downtown transit corridor with combination of bus rapid transit (BRT), local, and express bus service
 - o Local routes serve communities in both north and south Minneapolis
 - o Service includes METRO C Line and future METRO D Line (2022) BRT
 - o Design maintains curbside uses like parking and deliveries
- Traffic analysis: with two lanes available general traffic will operate within acceptable range for downtown context

Interested in this project? We'd like to hear your thoughts.

Becca Hughes

Senior Transportation Planner
City of Minneapolis
Rebecca. Hughes@minneapolismn.gov
612-673-3594

Michael Mechtenberg

Program Manager
Metro Transit
Michael.Mechtenberg@metrotransit.org
612-349-7793



